Stoneygate Community Meeting

DATE: Monday, 18 July 2022

TIME: 6:00 pm

PLACE: St James the Greater Church Halls. St. James Terrace, Leicester. LE2 1NA.

Ward Councillors

Councillor Kirk Master Councillor Sharmen Rahman Councillor Aminur Thalukdar

YOUR community. YOUR voice.

Conduct Guidance

The behaviour of people at ward community meetings is important to the success of the meeting. Everyone attending today's meeting is kindly asked to comply with the following arrangements:

- Respect the views of others
- Keep to the Agenda
- One person speaks at a time
- Keep disruption to the minimum (mobile phones on silent) and no side discussions

If anyone does not comply with the guidance, they may be warned that they may be asked to leave the meeting.

Making Meetings Accessible to All

Access – Meetings are held in a variety of community venues. We will only hold meetings in venues where there is suitable access for wheelchairs. If you have any concerns about accessing a venue by wheelchair, please contact the Democratic Support Officer on the number given below. If you feel you may not be able to hear what's being discussed at a meeting please contact the Democratic Support Officer on the number given below.

Braille / Audio tape / Translation

If you require this please contact the Democratic Support Officer (production times will depend upon equipment/facility availability).

Social Media - The Council is committed to transparency and supports efforts to record and share reports of proceedings of public meetings through a variety of means, including social media. If you wish to film proceedings at a meeting please let us know as far in advance as you can so that it can be considered by the Chair of the meeting who has the responsibility to ensure that the key principles set out below are adhered to at the meeting.

Key Principles. In recording or reporting on proceedings you are asked:

- ✓ to respect the right of others to view and hear debates without interruption;
- ✓ to ensure that the sound on any device is fully muted;
- ✓ where filming, to only focus on those people actively participating in the meeting;
- ✓ where filming, to (via the Chair of the meeting) ensure that those present are aware that they may be filmed and respect any requests to not be filmed

1. INTRODUCTIONS, APOLOGIES AND DECLARATIONS

Councillors will elect a Chair for the meeting.

The Chair will introduce those present and make any announcements.

The Chair and other Councillors who are present will make any declarations as required by the Councillors' Code of Conduct.

2. ACTION LOG OF PREVIOUS MEETING Appendix A

The Action Log from the meeting held on 1st December 2020 is attached and Members will be asked to confirm it as an accurate record.

3. WARD COUNCILLORS FEEDBACK

Councillors will provide an update on ward related matters.

4. LOCAL POLICING UPDATE

Officers from the Local Policing Unit will be at the meeting to provide an update on police issues in the Stoneygate Ward.

5. CITY WARDEN UPDATE

The City Warden will give an update on issues in the Stoneygate Ward.

6. HIGHWAYS UPDATE

7. WARD COMMUNITY BUDGET

Councillors are reminded that they will need to declare any interest they may have in budget applications, and/or indicate that Section 106 of the Local Government Finance Act 1992 applies to them.

8. ANY OTHER BUSINESS

Please help us to improve Community Meetings by filling in an **Evaluation sheet** to let us know what you thought of the meeting. Thank you.

For further information, please contact

Punum Patel, Ward Community Engagement Officer (tel: 0116 454 6575 email: Punum.Patel@leicester.gov.uk)

Or

Katie Jordan, Democratic Support Officer (tel: 0116 454 2616 e-mail: Katie.Jordan@leicester.gov.uk)

www.leicester.gov.uk/communitymeetings

Contact address: Granby Wing, City Hall, 115 Charles Street, Leicester, LE1 1FZ

APPENDIX A

STONEYGATE COMMUNITY MEETING

TUESDAY, 1 DECEMBER 2020

Held as a: Zoom Virtual Meeting

ACTION LOG

Present: Councillor Master (Chair) Councillor Rahman Councillor Thalukdar

<u>NO.</u>	ITEM	ACTION REQUESTED AT MEETING
26.	INTRODUCTIONS, APOLOGIES, AND	Councillor Master as Chair welcomed everyone to the meeting and led on introductions.
	DECLARATIONS OF	There were no apologies for absence.
		There were no declarations of interest.
27.	ACTION LOG	The action log of the previous meeting held on 5 March 2020 was confirmed as a correct record.
		It was noted that the action relating to feedback from speed surveys was the only pending action.
28.	WARD COUNCILLORS FEEDBACK	Councillor Rahman reported that work had been done during the Covid lockdown to support residents, including posting informational leaflets and supporting mutual aid groups. She also reported that case work was ongoing regarding housing and small business fund applications.
		Councillor Thalukdar reported that ward councillors had been meeting throughout the lockdown to ensure that they were keeping in touch with the community. He also reported that ward councillors had been attending public health briefings. He gave his thanks to community groups and frontline workers.
		Residents noted that Stoneygate had some of the highest number of Covid-19 cases in the city and asked what work had been done to mitigate the spread of the virus. Councillors reported that work was ongoing with particular communities. Council staff had gone door-to-door providing testing kits and information. Businesses in the ward had been encouraged to follow guidelines. It was noted that a large number of residents in the ward were frontline staff, which might contribute to the figures for the

		ward.
29.	LOCAL PLAN UPDATE	 Grant Butterworth, Head of Planning, gave a presentation on the Local Plan and its impact on Stoneygate ward (attached). It was noted that: The Local Plan covered the period from 2020-2036 and sought to meet the housing and
		 employment need for the city. There were no proposed development sites in Stoneygate ward, but some sites proposed were near to the ward boundary, as follows: A large housing development at the site of Leicester General Hospital. Two sites for office use near to the train station and Curve. Housing at Linden Street and the former Dunlop Works building. Several other smaller sites were noted. Public consultation for the Plan closed on 7 December.
		Residents asked if the Government White Paper on Planning would force the Local Plan to change. Grant Butterworth reported that changes from the White Paper would not come into effect for a few years and that it was hoped that the Plan could be brought to a submission stage as quickly as possible in order to avoid any changes.
		Residents asked why the consultation process was going ahead when Covid restrictions were in place. Grant Butterworth reported that consultation was due to take place in March 2020, but had to be delayed, and that the Government had advised that planning processes should continue. He noted that physical copies of the consultation forms had been distributed to residents.
		Residents asked why the Local Plan did not ensure more diversity in shopping areas such as Evington Road. Grant Butterworth reported that the Council was less able to set prescriptive policies on shopping areas due to Government policy.
		Residents asked if empty houses and large homes with few residents were considered in the Local Plan. Grant Butterworth reported that vacant houses were

		already part of the existing stock and therefore not
		included in the Plan, and that the number of residents in a house was not considered.
		Residents expressed concern that the loss of land for General Hospital services would cause issues for health care in the city. Grant Butterworth noted that that issue raised was covered by the UHL Reconfiguration consultation, which was also in progress. Councillor Master noted that he had asked for consultation on the UHL Reconfiguration to be sent to Stoneygate residents.
		Residents asked if social housing would be provided at the General Hospital site. Grant Butterworth reported that a certain amount of affordable housing was required but that the Government definition of affordable housing had changed.
		Residents asked if the proposed housing developments would have provisions for allotment space. Grant Butterworth reported that there was evidence on the Local Plan website about the supply of allotments.
		Residents asked what provisions there were in the Local Plan regarding climate change. Grant Butterworth reported that the Government had not made it clear to what extent Councils could set their own local energy policies and that the Council would go as far as the Government allowed them to.
30.	LOCAL POLICING UPDATE	Sgt Pete Colgate gave an update on policing issues in the ward. It was noted that:
		 There had been a decrease in reported crime compared to the same period last year, possibly due to the Covid lockdown. Local issues such as anti-social behaviour and drug use had been raised through the Neighbourhood Link app. The majority of Police time had been taken up with enforcing Covid rules. With reported breaches of the guidelines increasing since the November lockdown began.
		Residents were encouraged to work together as a community to keep abiding by the Covid rules. Residents were also encouraged to use the Neighbourhood Link app to report local issues.

31.	CITY WARDEN UPDATE	 Darren Evans, City Warden, was not present at the meeting although written update was presented by the Ward Community Engagement Officer. It was noted that: Darren Evans had been relocated to Victoria Park, allowing for close access to the ward. All fly tip cases had been resolved; although fly tipping was still occurring with mostly large items. Some fixed penalty notices had been issued to business owners not complying with Covid rules. The Bins on Streets project would have to be restarted at the new year due to attention being focused in other places.
32.	HIGHWAYS UPDATE	 Mark Govan, Highways Officer, gave an update on highways issues in the ward. It was noted that: The consultation on the Evington Valley Road 20mph scheme to introduce 20mph zones would soon end. A 20mph scheme was being looked at for several roads in the area of Osmaston Road. A one way scheme was being looked at in the Linton Road area. There were reports of speeding issues on Holmfield Road, speed surveys would be carried out in spring 2021. A pavement parking scheme was being looked at for Evington Road between the junctions of Cromer Street and Draper Street. Standard Highways services were ongoing. Residents praised the pop-up cycle lanes which had been placed around the city during the lockdown. Residents asked if the pavement parking scheme on Evington Road would reduce the width of the pavement. Mark Govan reported that any changes wouldn't bring pavement width below minimum standards, and that the pavement would still be usable for people with mobility scooters or pushchairs.

		near Medway School had been removed. Councillors reported that the racks had been placed there without consultation with Councillors or residents, and that the racks had been removed so that discussions could begin about where to put them. The Ward Community Engagement Officer noted that information requested at the last meeting relating to parking enforcement had been received. It was noted that 555 PCNs were issued between April and November 2020. A breakdown of PCNs follows: Evington Rd: 203 Osmaston Rd, 20 Glossop St, 23 Linton St, 28 Rowsley St, 26 Sawley St, 26 Sawley St, 23 Kedleston Rd, 19 Staveley Rd, 2 Draper St, 19 Lyme Rd, 52 Cromer St, 19 Chepstow Rd, 17 Kingston Rd, 52 Halsbury St, 14 Conway Rd, 8
33.	WARD COMMUNITY BUDGET	 The Ward Community Engagement Officer provided an update on applications submitted for support from the Ward Community Budget. Bangladesh Youth and Cultural Shomiti - £900 for renewal of CCT Muslim Community Association Leicester - £700 for Covid 19 support The Urban Equestrian Academy - £500 for UAE Advanced 16 program MBCOL Ltd - £450 for an Apple Macbook Mindful Warriors Digital Classroom - £500 for online yoga and mindfulness video Swar Music and Event Promotion - £500 for euphonious music healing therapy City Warden Service - £2000 for clean up of waste and fly tipping The remaining balance of £13,815 was noted. The deadline for applications over £500 was the end of January 2021.

		Councillors reported on ongoing discussions around the carry forward of a greater amount of the ward budget to 2021 due to support for certain events not being possible during 2020.
34.	ANY OTHER BUSINESS	Residents noted that the South Highfields Neighbourhood Association was currently looking at installing a friendly bench for the community in the Onslow Street Play Area. The email address for South Highfields Neighbourhood Association was noted as being <u>southhighfieldsneighbours@gmail.com</u> . There being no other business, the meeting closed at 6.36pm.

Draft Leicester Local Plan (2020 – 2036) Public Consultation

Stoneygate Ward Meeting

1st December 2020

The Importance of a Local Plan

Plan will cover the period 2020 – 2036 and seeks to:

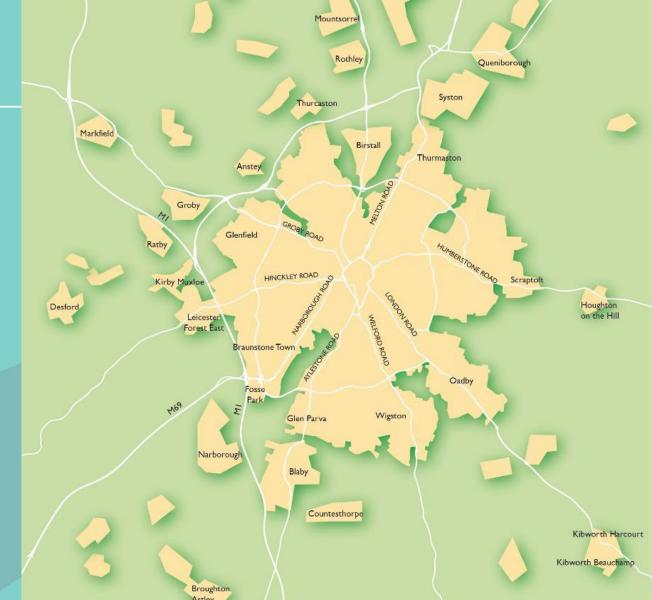
- Meet the needs for homes, jobs, shopping, and leisure
- Allocate sites for the above

 ∞

- Set the council's planning policies (e.g. Climate Change and Public Health)
 - Encourage Investment & Economic Growth
 - Facilitate Place-making and set high quality design expectations
 - It also includes specific policies to consider planning application
 - The plan needs to be evidenced as viable and deliverable

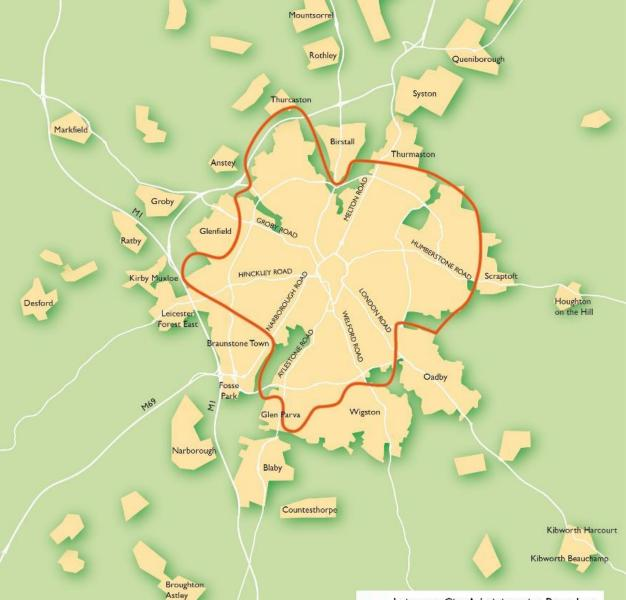


A Growing City



A Growing City

- Leicester has already grown through the boundary and will continue to do so
- Strategic Growth Plan –
- approved to shape the future
 of Leicester and Leicestershire
 to 2050
 - Recognises approx 1/3 City growth may need to be redistributed to Districts



Housing Strategy

- Housing Need -1,712 a year until 2036
- 29,104 dwellings over plan
 _ period
- Any unmet need will need to be redistributed to adjacent districts and agreed through a Statement of Common Ground



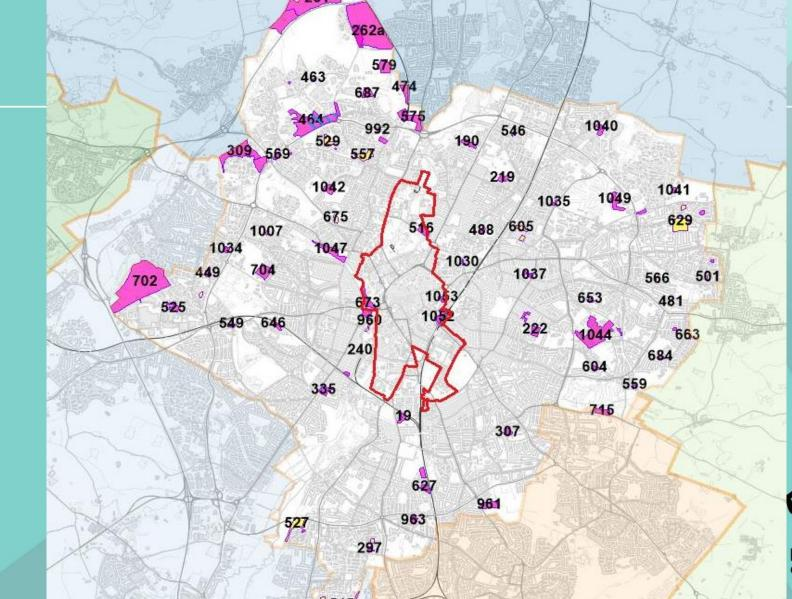


Housing Strategy – Draft Allocations

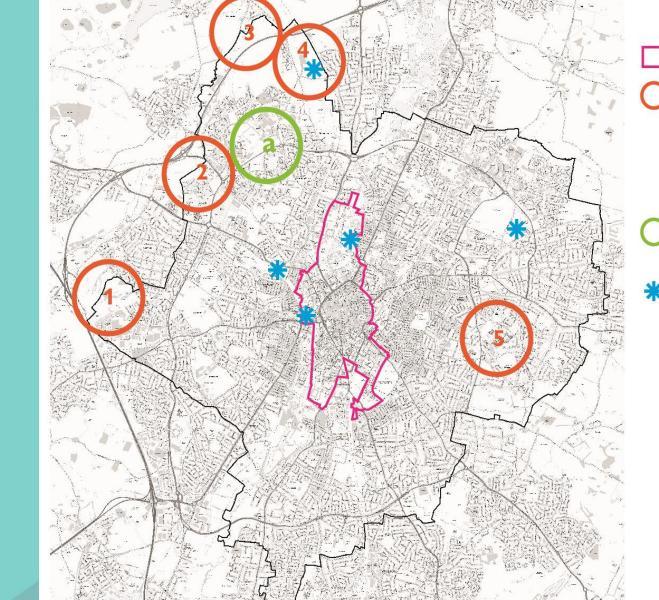
- 5 Strategic Sites
 - Former Western Park Golf Course (LCC ownership Housing/Open Space/Employment)
 - East of Ashton Green (LCC ownership Includes Open Space/Employment)
 - North of A46 bypass (LCC/Private ownership Including Open Space)
 - Land at Billesdon Close and Paddock (Private ownership)
 - Leicester General Hospital (NHS)
- Approximately 85 other sites for housing (Mix of LCC and Privately owned sites)
- Central Development Area (CDA) City Centre and Brownfield Sites
- Other Allocations Education, Gypsy and Travellers and Red Hill Roundabout



12







Central development area

Strategic housing site
1. Western Golf Course
2. Land West of Anstey Lane
3. Land North of A46 Western Bypass
4. Land East of Leicester Road
5. Land at Leicester General Hospital

Strategic employment site a. Land at Beaumont Park

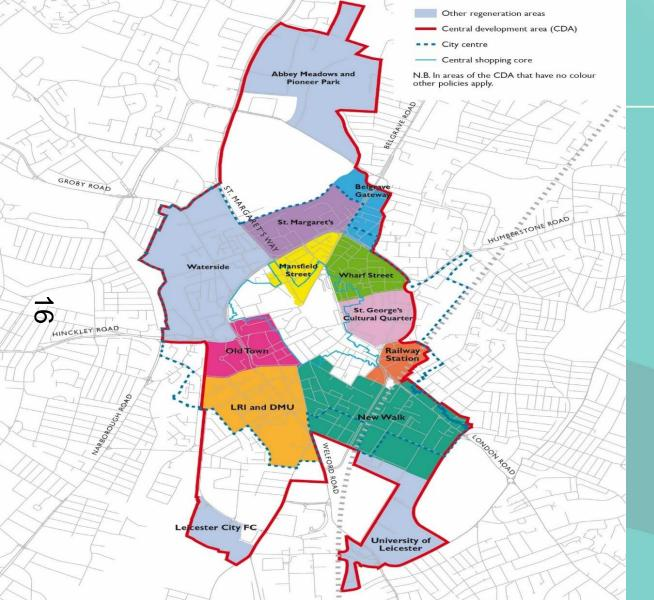
* Proposed new school allocation

Housing Strategy

- Housing need 29,104 dwellings
- ੱਜ Anticipated Supply identified in the Plan 21,362 dwellings

 Shortfall – 7,742 to be redistributed through agreement with the district councils





Central Development Area (CDA)

- Providing around 4900 dwellings
- Also focus for commerce, retailing, culture, leisure and entertainment
- Character Areas defined
- Protect and enhance Historic Environment



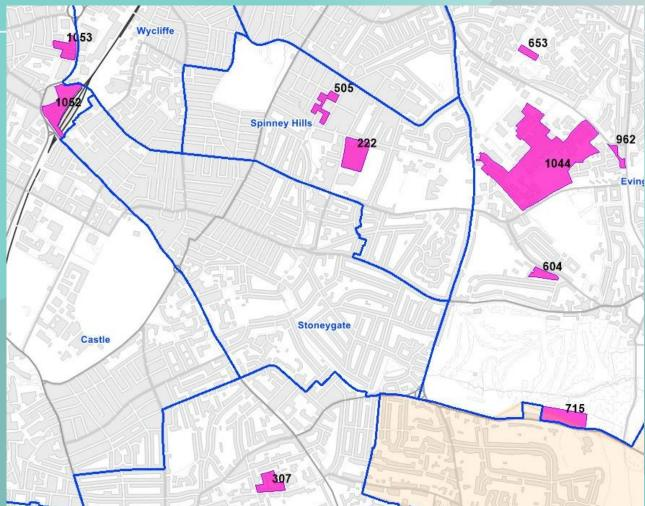
Key Strategy - Employment

- Employment Need 67 Ha for light/general industry and small scale storage
- Sites provide 44ha of employment land
 - 45,000 sqm offices
 - Large scale warehousing/storage provided mainly in districts



Overview of Sites

- No proposed development sites within Stoneygate
- However, there are
 both Strategic and
 non strategic sites in adjacent wards for
 - Residential (with public open space)
 - offices
 - employment land



Strategic Site: General Hospital

Housing

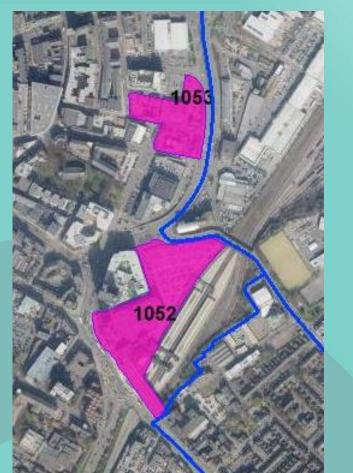
- 532 dwellings
- 28ha site
- 19•
- 3.98 ha public open space
- Submitted as part of a "call for Sites"
- Owned by NHS



Non-Strategic Sites

Sites 1052 & 1053

- Railway Station, former sorting office and station car park,
 Campbell Street. (2.74ha site)
- Land at Midland Street,
 Southampton Street, Nicholas
 Street and Queen Street. (1.18ha)
- Potential office use





Non-Strategic Sites

Sites 505 & 222

- Dorothy Road/ Linden Street / Constance Road (505): 26 dwellings
- 21
- Site 222: Evington Valley Road (former Dunlop Works):
 - Mixed use residential and employment Uses.
 - 45 dwellings
 - Employment capacity (to be determined by scheme feasibility.





Non-Strategic Sites

Sites 604 & 715

- Linden School Playing Fields (site 604): 17 dwellings
 N
 - Land north of Gartree Road (site 715): 30 dwellings



Non strategic sites

- Mary Gee Houses: 101-107 Ratcliffe Road (Site 307)
- & Residential development
- Recent application (20190433) for 100 flats with care for the elderly





Key Strategy – Open Space

- Balance between Housing, Employment and Public Open Space
- Informed by the Open Space Sports & Recreation Study (OSSR)

24

 Combination of population growth and planned development will mean that some green wedge will be lost and quantity of public open space will be reduced



Supporting Evidence

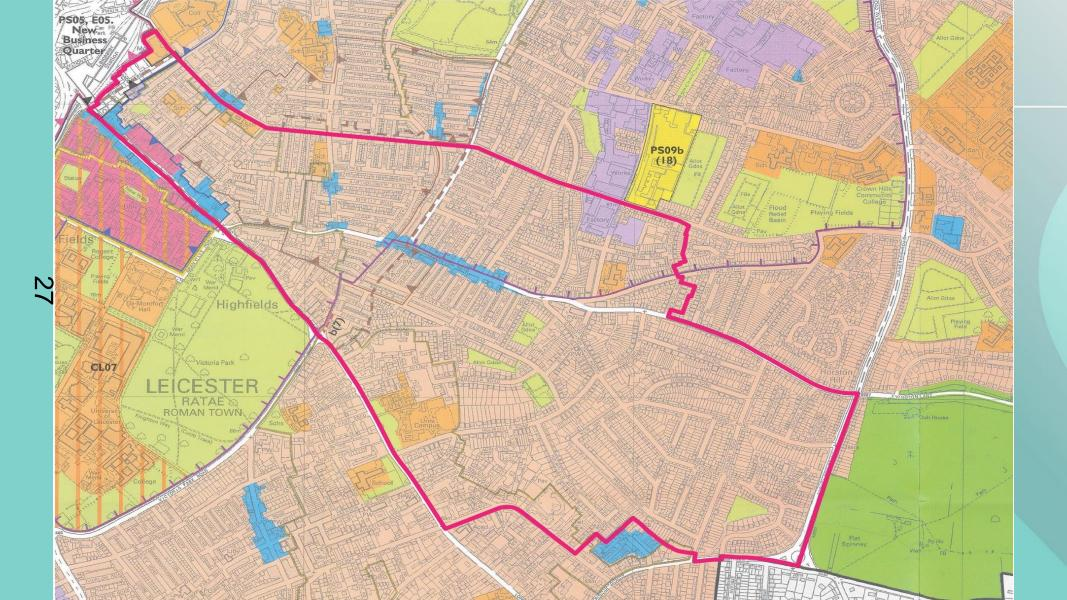
- Independent Infrastructure Assessment looking at needs over Plan Period :
- 25
- Potential future Library, Youth Services and Community halls
 - Sports and Leisure facilities
 - Health Care provision
 - Emergency Services inc liaison with Police Service



Local Issues – Stoneygate

- Conservation
- Students
- B HIMOs
 - Highway Improvement Lines
 - Shopping centres





Timetable

28

- Issues and Options Public Consultation complete
- Emerging Options, Sites and Development Management Policies – Public Consultation completed
- Full Council 19th February 2020 approved
- Public Consultation (Reg 18) Started 14th September 2020 for 12 weeks (Ends 7th December)
- Submission Local Plan Consultation (Reg 19) Autumn 2021
- Adoption Summer/Autumn 2022



